# Geographic names authorities, standardization and international cooperation


Helen Kerfoot Former Chair, UNGEGN / Emeritus Scientist, Natural Resources Canada



# BGN at 100 years inergy, Mines and Énergie, Mines et Ressources Canada HURON LAC ERIE AYS DES ERIE

Canadä


Canadian Permanent Committee on Geographical Names Comité permanent canadien des noms géographiques



In recognition of international cooperation in toponymy

- Our border through maps and names
- Surveying 49<sup>th</sup> Parallel in the West
- "USA" in Québec
- Thousand Islands
- Across the Niagara
- Honouring American Presidents
- Men of the International Boundary
- Treatment of names of shared features

### Public enquiry – who can approve a name?



He assumed that the United Nations could approve this!



# Early days at the UN

- 1948 UN Economic and Social Council (ECOSOC)
- 1959 ECOSOC resolution 715 A (XXVII)
- 1960 First experts group meeting
- 1967 First Conference on standardization of geographical names
- national standardization
  - basis of international standardization
    - romanization
    - resolution I/4 ... foundation





### Cornerstone – names authorities

- Authorities come in "different shapes and sizes"
  - depends on government, nature of country, languages ...
- (1) No national names authority National mapping agencies
- (2) Centralized names authority
  - decisions made by one group
  - sub- or advisory committees
  - Madagascar, Estonia, Hungary

- (3) Decentralized authority
  - decisions at regional level
  - central coordination
  - Australia, Canada, Malaysia
- (4) National and regional level authorities
  - USA, South Africa





### Street names – demands of urban growth

China (Dai, 2006)





The World (You, 2009)

- Urban dwellers (UN data)
  - 50% 2008
  - over 80% 2030



20,000 new urban names each year



#### Street names



#### World Bank Report, 2005

50% of city streets in sub-Saharan Africa - no names or addresses

- densification of central core and urban expansion

Financing of street addressing and database initiatives

- use of numbering system, gradually augmented by names

#### Yaoundé, Cameroon

1670 streets listed; 6 zones; street map printed







### New names board acts – cultural heritage

#### Burkina Faso ... décret 2013

- To conserve place names
- To preserve or re-appropriate national toponymic heritage, relevant to culture and language

#### Tunisia ... décret 2013

The CNT - conserving and developing the national toponymic heritage ...

preserving specifics of spoken
 Tunisian and assuring studies are
 undertaken on geographical names



### Language, history, cultural heritage, identity

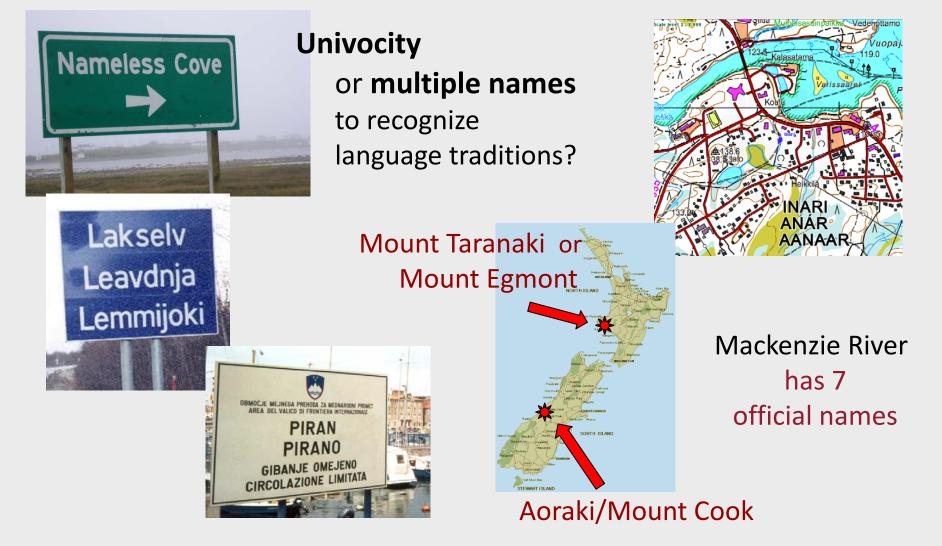
Toponyms link man and the land; points of reference; bearers of history and language; carriers of our identity







### Language and history – one name or more?



# Time sequence of names authorities

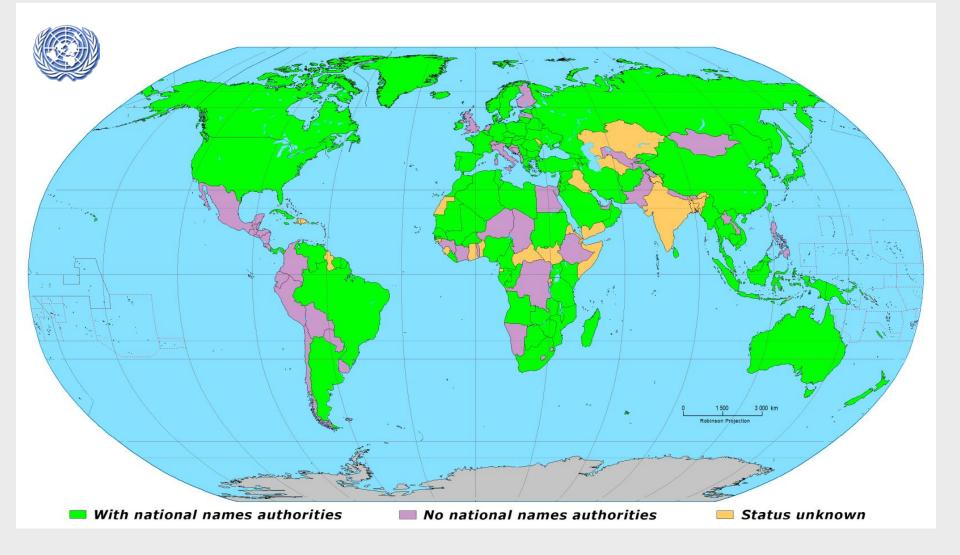
Iceland 1935


- Historically many lists of place names (e.g. explorers' maps)
- Early boards
  - USA 1890 Canada 1897
  - Denmark 1910
  - New Zealand 1946
     Ireland 1946
- Now ~ 80 countries have national authorities
- Most recent:
  - 2013 Saudi Arabia, Burkina Faso, Tunisia
  - 2010 Sri Lanka, Denmark Føroyar
  - 2009 Mozambique, Afghanistan, Serbia, Brazil
- Although established by law

   some boards are non-functional



#### Geographical Names Authorities (01/2015)






UNIVERSIDADE EDUARDO MONDLANE

#### What is

### important

?





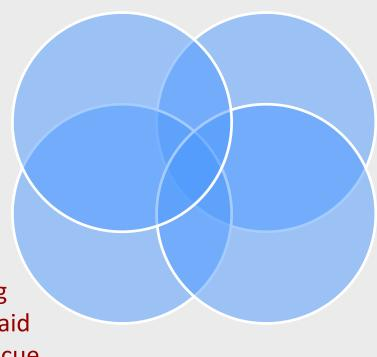
# Benefits of standardized names?

#### Technical benefits

e.g. Mapping / GIS Information management

# Social benefits

e.g. Urban planning Humanitarian aid Search and rescue



#### Economic benefits

e.g. Infrastructure Tourism promotion Delivery services

#### Cultural benefits

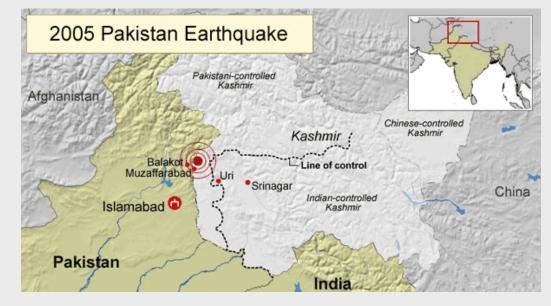
e.g. Recording history Language retention Identity



## Lack of standardized data ...

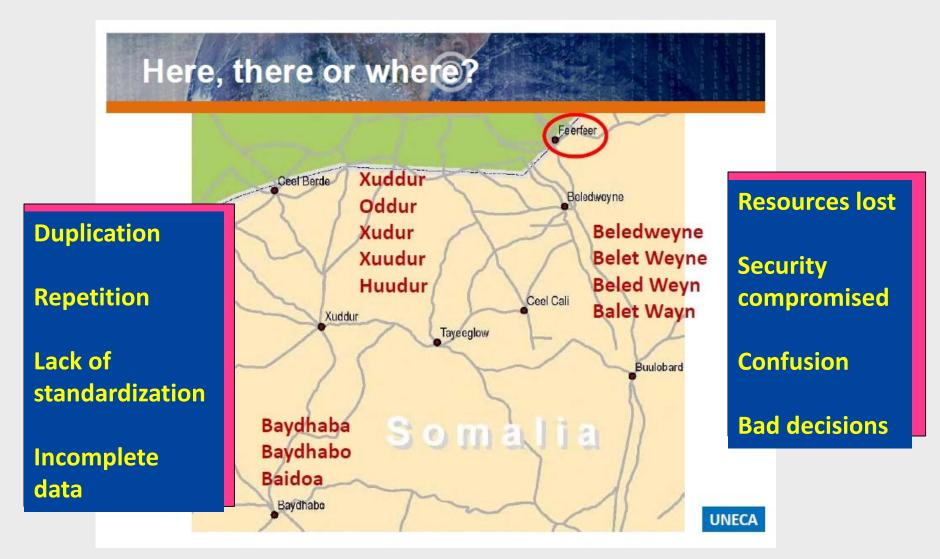
- United Nations Office for the Coordination of Humanitarian Affairs (OCHA)
  - Earthquake in Pakistan, 2005
    - delays in providing assistance to remote villages
    - difficult to obtain standardized names, coordinates of villages, gazetteers, population statistics, maps





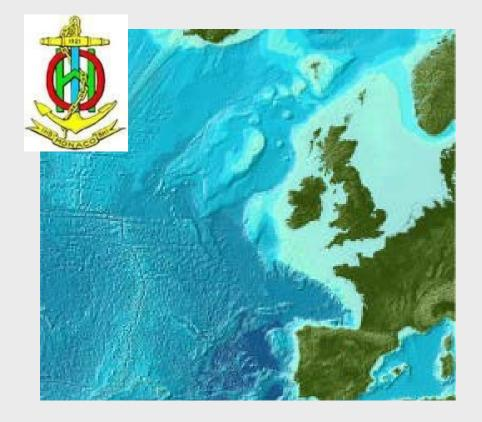


## Data or scrambled eggs?



#### **IHO & SCUFN**

International Hydrographic Organization (IHO) GEBCO Sub-Committee on Undersea Feature Names (SCUFN)



- IHO coordinating activities
- no decisions on ocean names, but influence through publications
- S-23 Limits of Oceans and Seas (update 1953 edition)
- SCUFN online gazetteer

http://www.iho.int/srv1/

#### Beyond Earth - IAU International Astronomical Union (IAU) Working Group for Planetary System Nomenclature (WGPSN)



By early 1970s great interest in space exploration and features
 on the Moon and the planets

- 1973 WGPSN authorizes names
- Gazetteer of Planetary Nomenclature (USGS maintains online)



http://www.iau.org http://planetarynames.wr.usgs.gov



#### Continued need for standardized geographical names









#### Thank you!



